

Precision in Motion.

Geodetics is an Advanced Sensing and Navigation Company Based in the U.S.A.

- ✓ BIM & Construction
- ✓ Agriculture
- ✓ Mining
- ✓ Infrastructure Inspection
- ✓ Oil and Gas
- ✓ Self-driving cars
- √ Forestry
- √ Tower inspection



## Geo-MMS™ LiDAR

# LiDAR Mobile Mapping System







# Geo-MMS™ LiDAR LiDAR Mobile Mapping System

Geo-MMS LiDAR is a LiDAR mapping payload for drone or ground vehicles. Geo-MMS LiDAR includes a highperformance dual-antenna inertial navigation system coupled with an on-board LiDAR sensor. Raw sensor data is processed in real-time or post-mission using Geodetics' extensive software suite to provide high-accuracy directly geo-referenced LiDAR point clouds in the LAS format. Geo-MMS LiDAR is compatible with Geodetics' Point&Pixel product for creating colorized LiDAR point clouds.

#### **LiDAR Point Cloud Accuracy\***

IMU Grade	Accuracy
MEMS	± 5 cm
Fiber Optic Gyro	± 3 cm

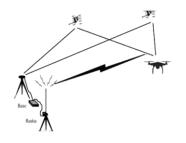
<sup>\*</sup>Actual accuracy is dependent on GPS processing options (RTK, PPK, WAAS), ionospheric conditions, satellite visibility, flight altitude (AGL) and other factors

### LiDAR Sensors: Velodyne VLP-16, HDL-32E, VLP-32C (Others available upon request)

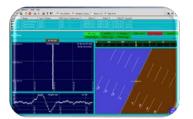
Parameter	Commercial Configurations
Size / Weight / Power	44 in <sup>3</sup> (5.5x4.0x2.0) 3.5 lbs.* / 10 – 30 VDC @ 2 Amps min.
Real-Time Data Output	Navigation solutions at up-to 125 Hz. available via Ethernet or RS-232
Data Recording/Logging	Navigation solutions, raw GPS, IMU and LiDAR point clouds

<sup>\*</sup>Weight with VLP-16 LiDAR without mounting assembly. Total weight depends on system options and setup configuration.

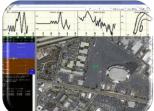
## **Available Options**



RTK Bundle **Real-Time Kinematic** 



**PPK Bundle Post-Processing Kinematic** 



**Real-Time Performance Monitoring Real-Time Point Density Map Visualization** 





**Mounting Assembly** DJI Matrice M600 Pro



Point&Pixel Colorized LiDAR Point Clouds





